

Opening Remarks

Dr. Widi A. Pratikto, Ph.D.

Executive Director of CTI-CFF Regional Secretariat





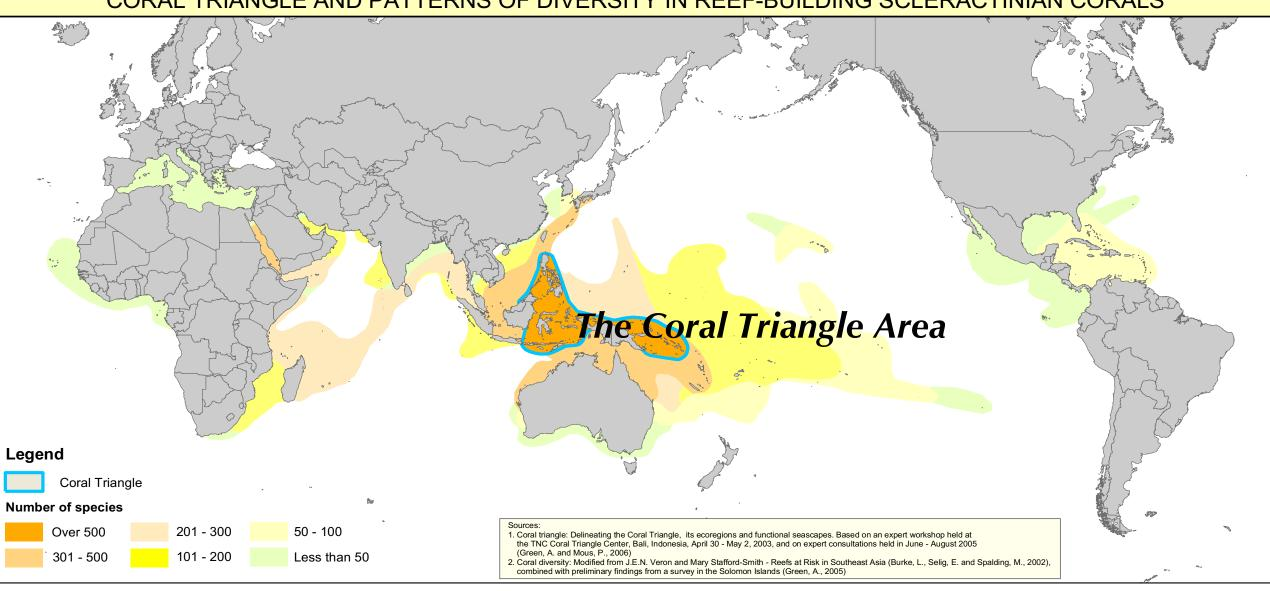
Introduction

The Coral Triangle Initiative on Coral Reefs, Fisheries, and Food Security (CTI-CFF)
was launched in May 2009 in Manado, Indonesia when the Heads of States of CTI-CFF
Member States attended the CTI-CFF Summit

- CTI-CFF is a multilateral partnership of six countries (i.e. Indonesia, Malaysia, Papua New Guinea, the Philippines, Solomon Islands and Timor-Leste) to sustain extraordinary marine and coastal resources by addressing crucial issues such as food security, climate change and marine biodiversity conservation
- The Coral Triangle region is demarcated by a "scientific boundary", which occurs the highest diversity of coral species and reef fish in the world and is located at the confluence of the Western Pacific and Indian Oceans.
- The skeletal framework of CTI-CFF activities includes regional level, national level and partners level.

Small, but "the global center of marine diversity"... (Veron et al., 2009)

CORAL TRIANGLE AND PATTERNS OF DIVERSITY IN REEF-BUILDING SCLERACTINIAN CORALS



Seagrass Species Richness CORAL TRIANGLE

EEZ boundaries: Flanders Marine Institute (VLIZ). Distribution of Mangroves : Spalding, M., Kainuma, M. and Collins. L. (2010) World Atlas of Mangroves. A 17-20 collaborative project of ITTO, ISME, FAO, UNEP-WCMC, UNESCO-MAB, UNU-INWEH and TNC, Earthscan, London, 319pp. Download from UNEP-WCMC's Ocean Data Viewer

http://data.unep-wcmc.org/datasets/22.

Diversity of mangrove species: Ibid.

1. Singapore and Brunei are not members of the CTI-CFF;

Coral Triangle scientific boundary (Veron et al. 2009)

Coral Triangle Initiative on Coral Reefs, Fisheries

and Food Security (CTI-CFF) implementation area

- 2. This boundary is based on the Exclusive Economic Zones (EEZ) of the CTI countries. EEZ internal boundaries are not shown;
- 3. Disputed boundaries exist in this geography;

.... Dashed line represents disputed EEZ boundary

- 4. Boundaries are only for illustration and are not legally binding.
- USAID ASIA




Global distribution of seagrasses (V2.0, 2005) prepared by UNEP World Conservation Monitoring Centre (UNEP-WCMC) in collaboration with Dr. Frederick T. Short. Download from UNEP-WCMC's Ocean Data Viewer (points) http://data.unep-wcmc.org/datasets/9 and (polygons) http://data.unep-wcmc.org/datasets/10.

EEZ boundaries: Flanders Marine Institute (VLIZ)

Distribution of Seagrass (points and polygons):

Seagrass species Richness: Global seagrass diversity (V 1.0, 2003) prepared by UNEP World Conservation Monitoring Centre (UNEP-WCMC) in collaboration with Dr. Frederick T. Short. Download from UNEP-WCMC's Ocean Data Viewer http://data.unep-wcmc.org/datasets/11

1-2 3-6 7-9 10-11 12-15



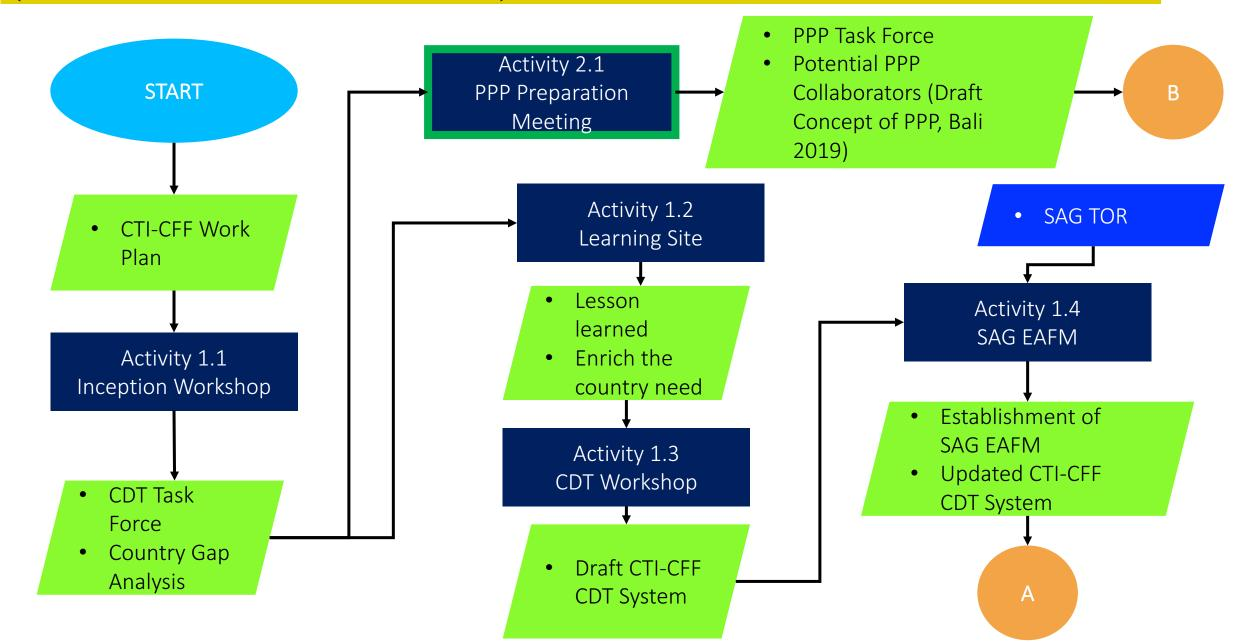




- 1. Singapore and Brunei are not members of the CTI-CFF;
- 2. This boundary is based on the Exclusive Economic Zones (EEZ) of the CTI countries. EEZ internal boundaries are not shown:
- 3. Disputed boundaries exist in this geography: 4. Boundaries are only for illustration and are not legally binding



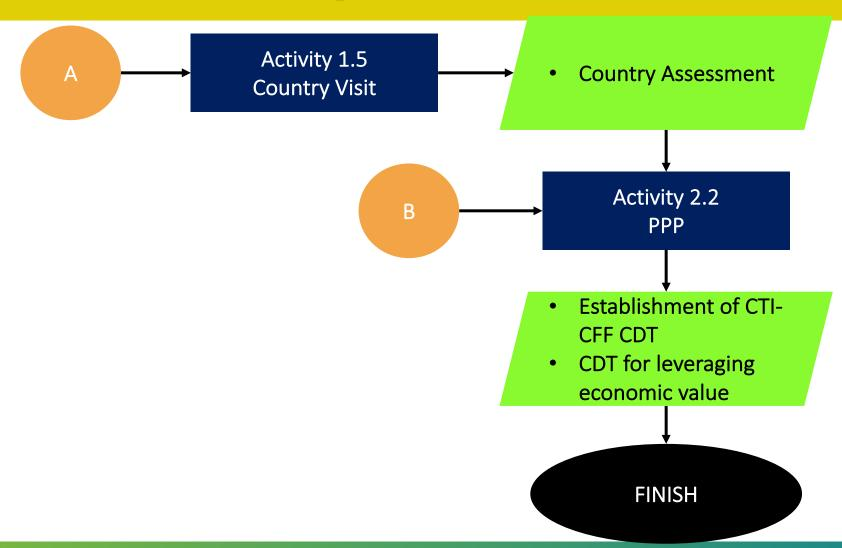
USAID Work Plan Flow Chart/Road Map (Based on Time Schedule 2017-2019)







USAID Work Plan Flow Chart/Road Map (Based on Time Schedule 2017-2019)



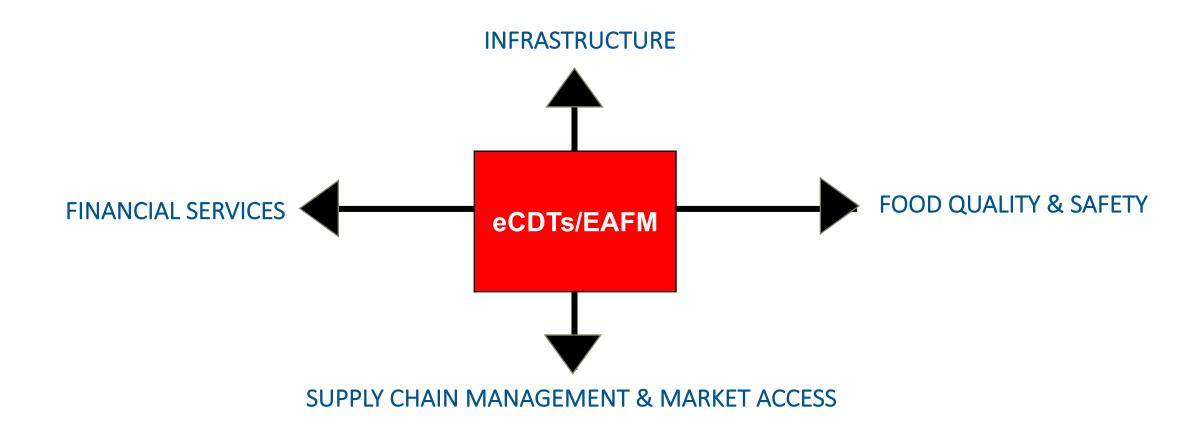
CTI-CFF/USAID PPP on Sustainable Fisheries Management

- 1. <u>CTI-CFF with a support from USAID/RDMA</u> to develop the most applicable PPP platform for sustainable fisheries across CT6 countries
- 2. <u>USAID Oceans to utilize the PPP platform</u> by applying an electronic Catch Documentation Traceability system (eCDTs) for massive implementation in the CT6 countries
- 3. The PPP is inline with the CTI-CFF guiding principles i.e. inclusive and engage multiple stakeholders (private sectors, governments, donors, and communities)





eCDTs/EAFM AXE





- 1. <u>Introduce and build better understanding concept of PPP</u> in sustainable fisheries to CT member countries through National Coordination Committee of CTI-CFF.
- 2. <u>Develop better and suitable PPP arrangement</u> which allows member countries to actively participate in the development of PPP activities related i.e. CDT systems in seafood value-chains.
- 3. <u>Establish a quasi PPP task force</u> to assist development and preparation of countries PPP proposals and arrangement.

Output of PPP Preparation Meeting

- 1. Report on the PPP Preparation on the sustainable fisheries
- 2. List of PPP Task Force

Outcomes of PPP Preparation Meeting

- To have better perspective and engagement in developing PPP concept and implementation in the sustainable fisheries
- To prepare a generic PPP Task Force to guide the development of PPP arrangement





Potential PPP Areas

The followings are the example of potential PPP areas which can be exercised for this activity.

Infrastructure

- One-stop fisheries stations offering supplies, finance, extension, technical and social services
- Transportation and logistics
- Potable water access for fish-processing facilities and social and health uses
- Wastewater treatment

Supply-Chain Management and Market Access

- Production standards
- Niche product development
- Post harvest logistics and handling
- Fish collection points
- Processing infrastructure
- Market information services
- Trade systems and auctions

Food Quality and Safety

- Certification services
- Marketing alliances

Financial Services

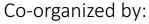
- Microcredit
- Credit guarantees
- Specific loans connected with skills development
- Lease or franchise models

Organized by:



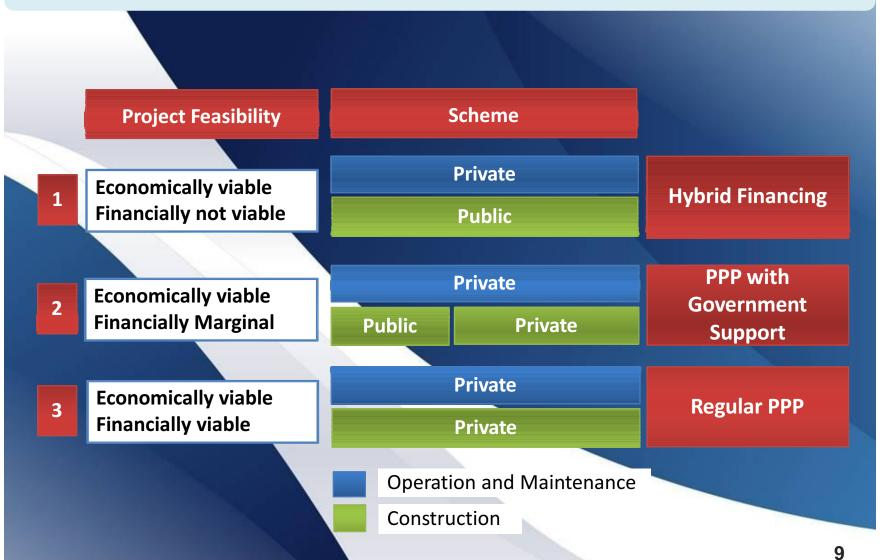
Supported by: 🥒







Implementation of Financing Alternatives on PPP Scheme





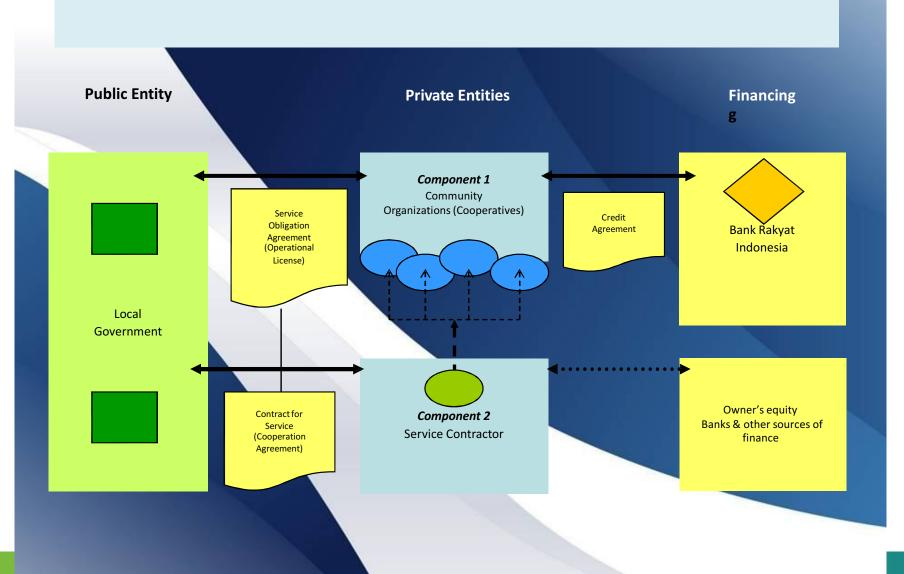


PPP Projects

 Goal: To increase the sustained access of small cities/peri-urban residents to infrastructure together with community-based organizations/small scale corporation











Roadmap Towards ... Bali CTI-CFF PPP on Sustainable Fisheries Management, 2019







Agenda of PPP Preparation Meeting

- 1. Opening Session
- 2. PPP concept, design, and arrangement for sustainable fisheries management
 - 3. Sharing Countries' PPP Best Practices and Identifying Prioritized PPP Areas of Development for Fisheries (Policies, Arrangement, Opportunities and Challenges)

4. Private Sectors in Small Scale Fisheries Infrastructure

5. CTI-CFF PPP arrangement: next plan of PPP activity in 2019 and proposed establishment of quasi task force for CTI-CFF PPP on Sustainable Fisheries

6. Wrap Up and Closing Session

 Overview of PPP Concept, Design, Arrangement

Day 1

Sharing Countries' PPP

Finish
Day 2

- Concept PPP, Bali2019
- List of PPP taskforce

Start



Conclusion

- 1. The role of CTI-CFF is imperative in conserving and sustainably managing coastal and marine and resources within the Coral Triangle region. In this regard, the financial support and technical assistance should be maintained to energize all efforts towards the achievement of the RPOA goals along with its targets and regional actions.
- 2. The financial support and technical assistance should be maintained to energize all efforts towards the achievement of sustainable fisheries, especially on the development of PPP platform across CT6 countries

Concusion (continued)

- 3. eCDTs is one of the ultimate goals of PPP implementation across CT6 Countries to create the following benefits:
 - A. Improve the quality of service
 - B. Increase investment
 - C. Accelerate the infrastructure development
- 4. Hoping all the participants will be having enjoyable discussions and conclusions.



TERIMA KASIH – MARAMING SALAMAT – TERIMA KASIH – TAGIO TUMAS – OBRIGADO – TANK IU

